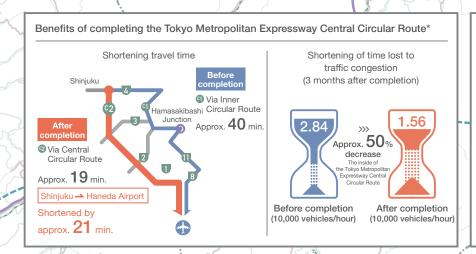
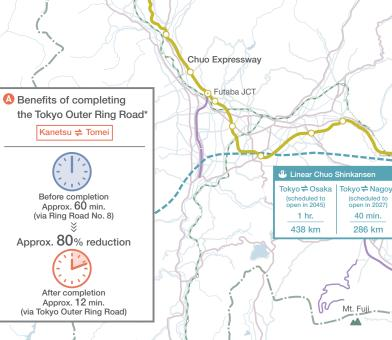
Transportation in the Greater Tokyo Area is supported by a road network built around three circular and nine radial expressways, and a concentrated railway network said to be the world's best

By 2020, the three ring expressways should be 90 percent complete





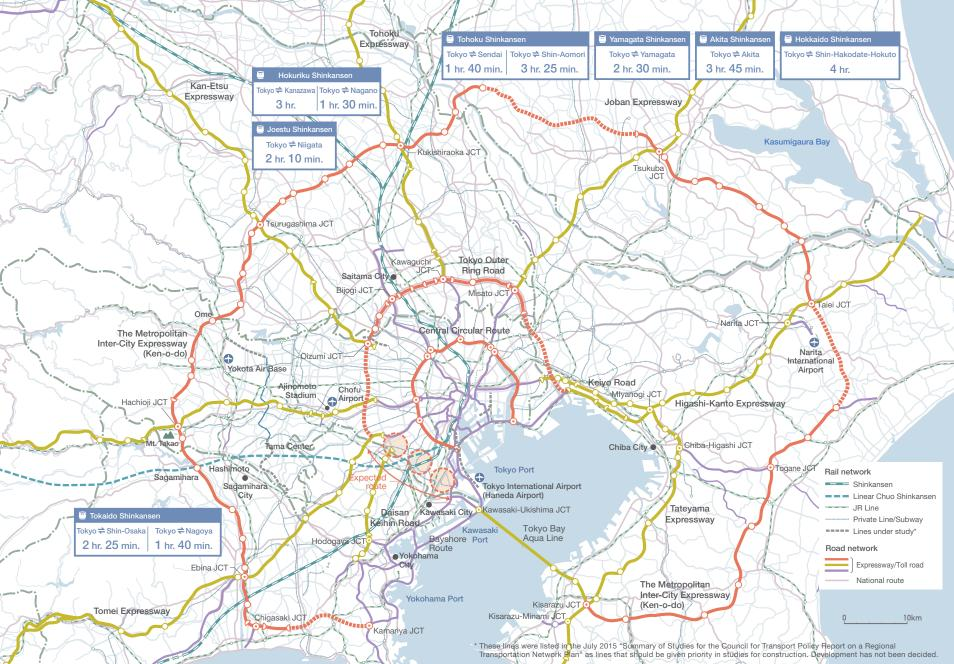
Enlarged map of central Tokyo

(Haneda Airport)

Otsuki JCT

40 min.

286 km



Source: *Compiled from Metropolitan Expressway Company Limited, "Use of Tokyo Metropolitan Expressway Central Circular Route (Wangan Line - Chibuya Line) Three Months After Opening" (July 2015)